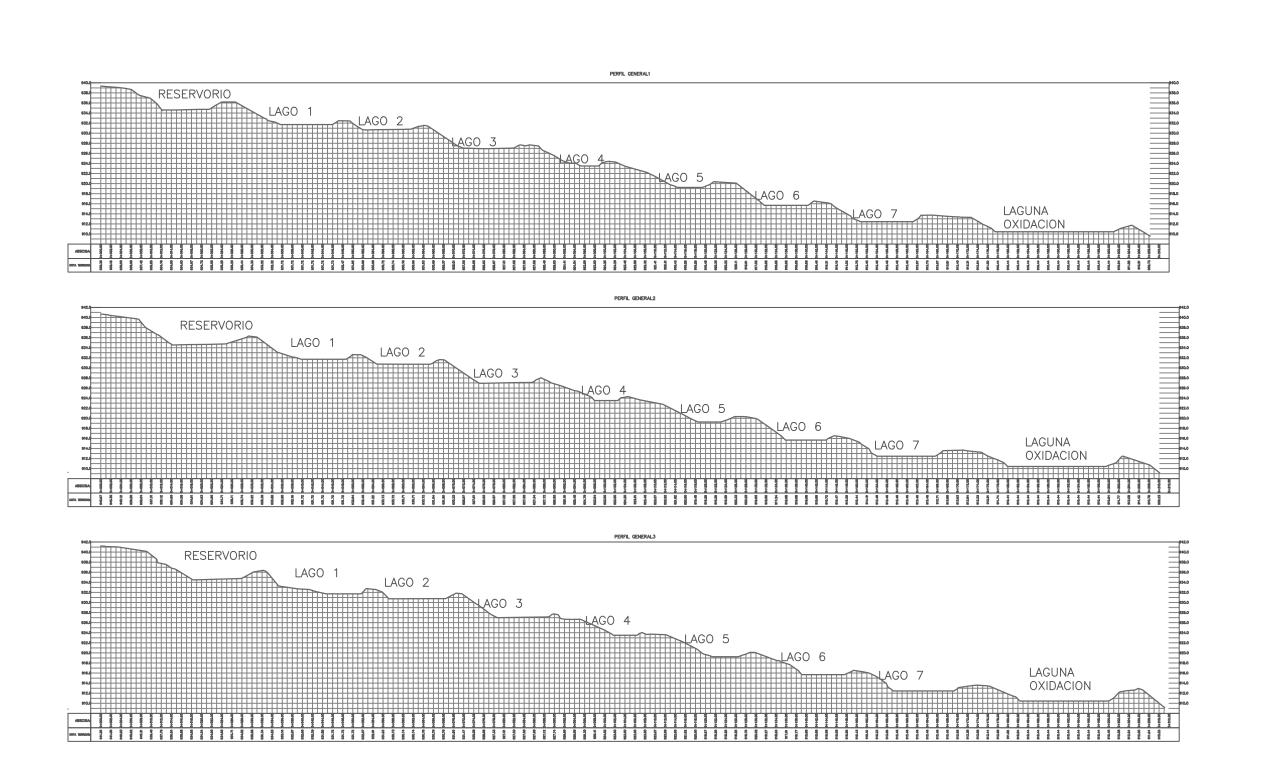
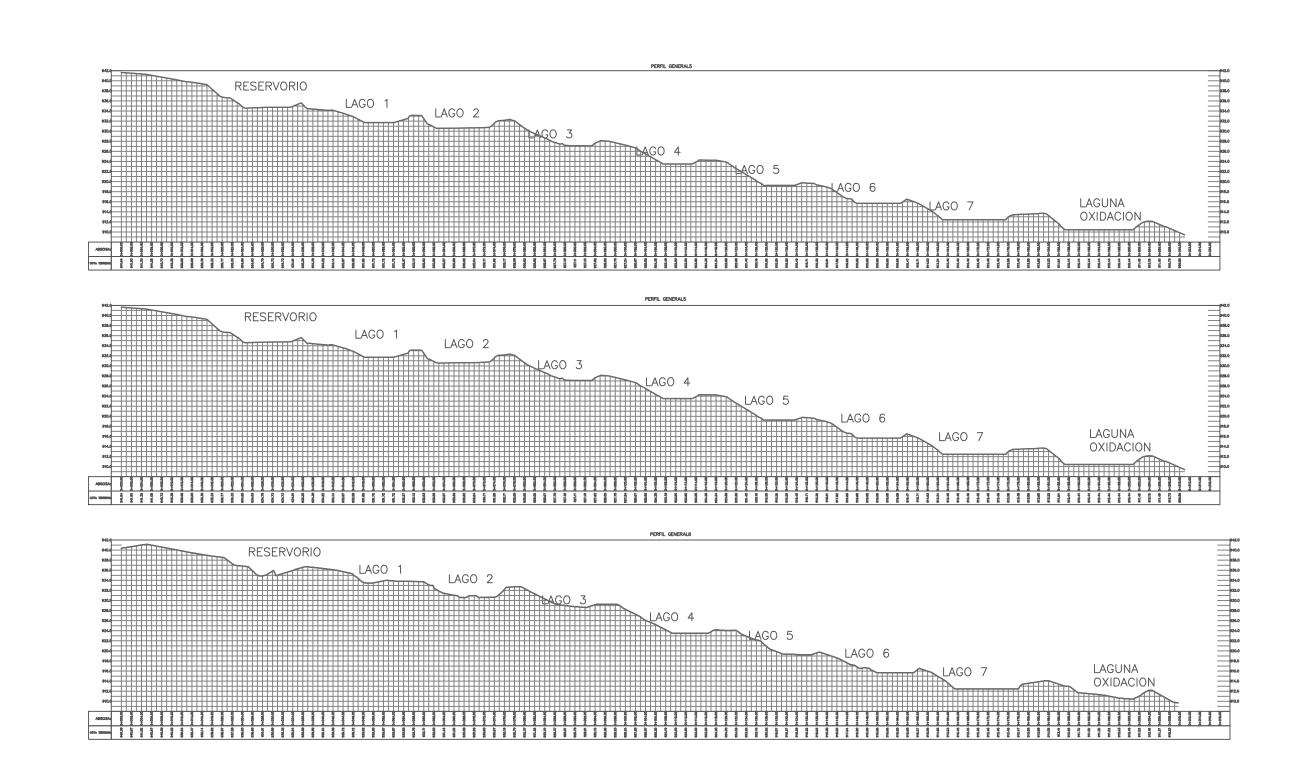
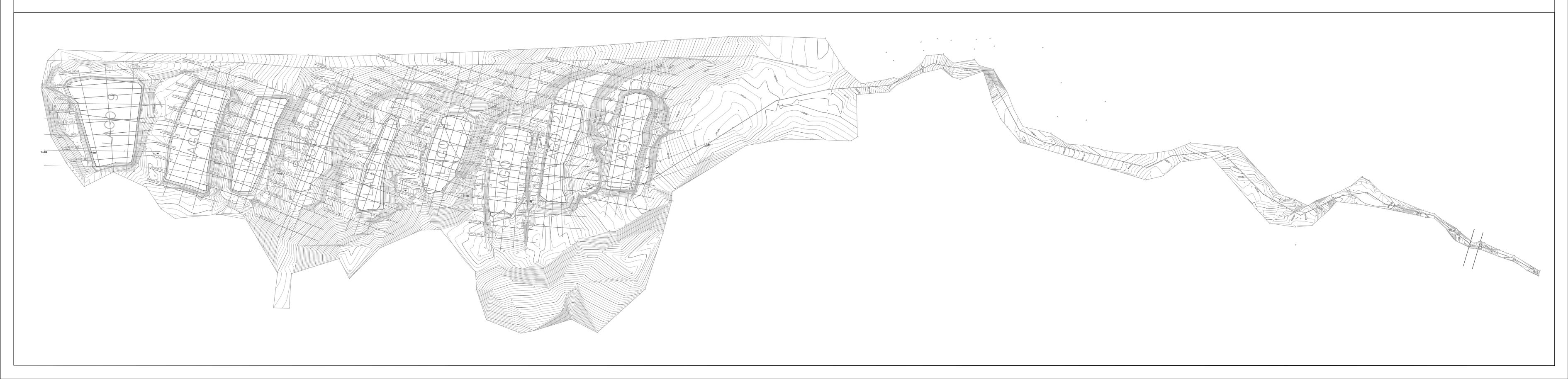


PERFILES GENERALES

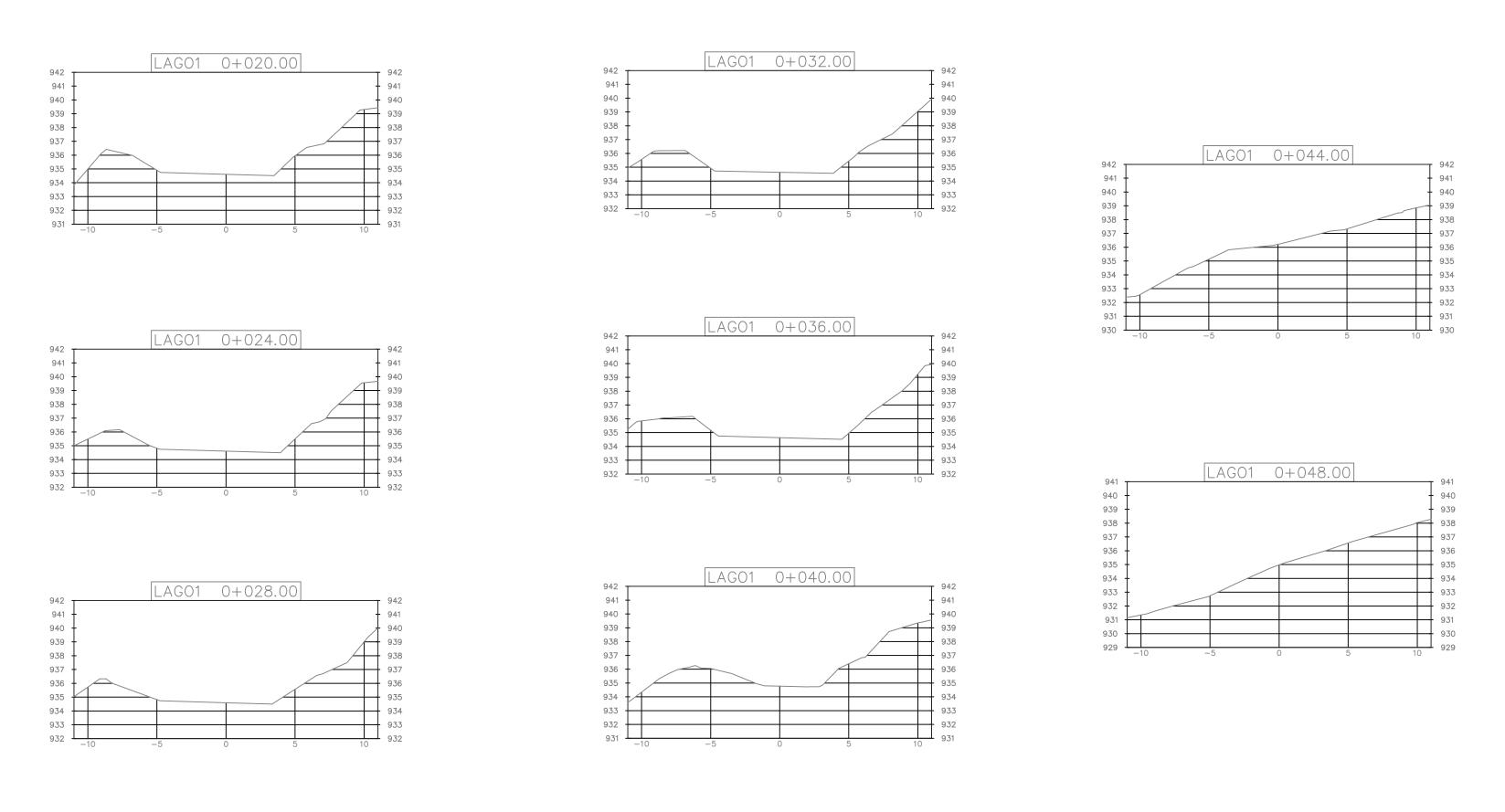




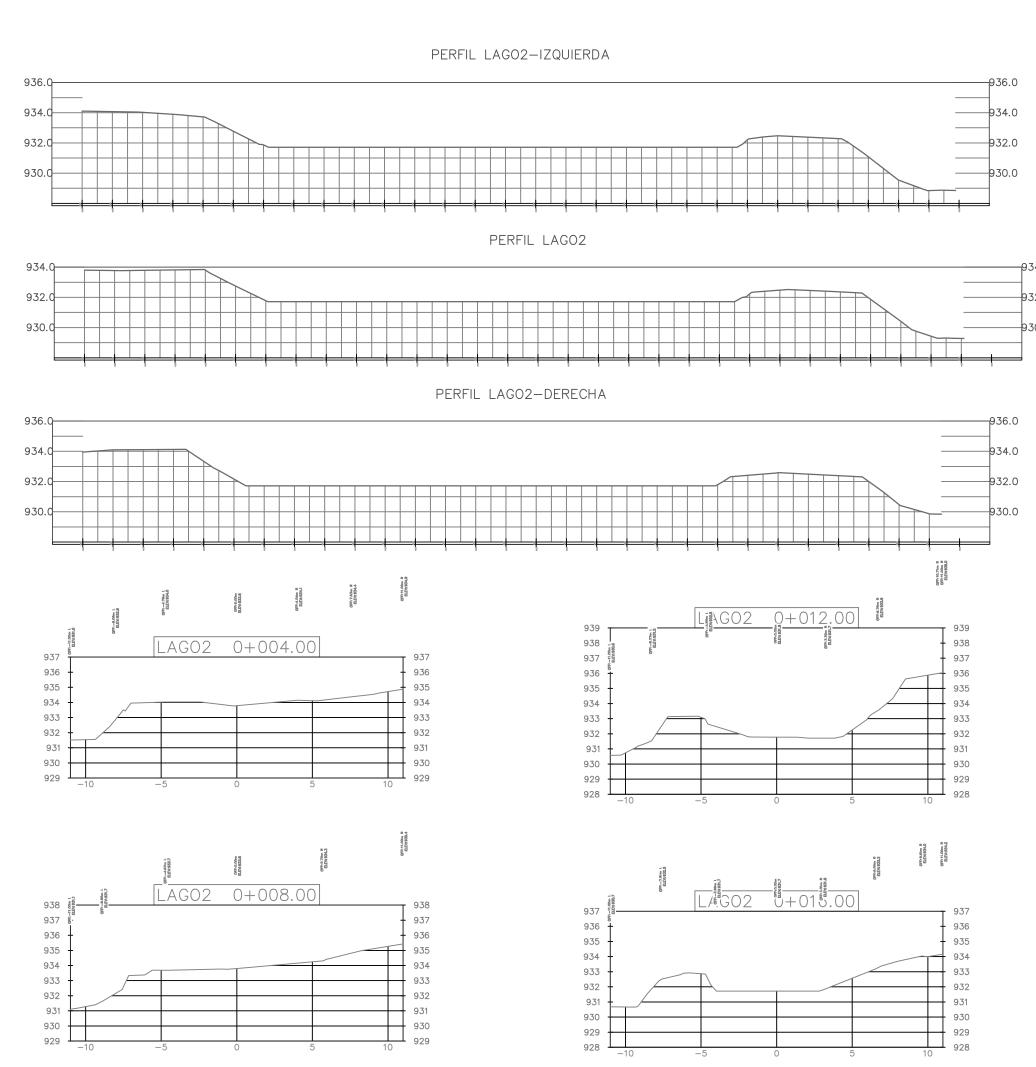


PERFILES LONGITUDINALES DE CADA LAGO PERFIL LAGOT-IZQUIERDA PERFIL LAGOT PERFIL LAG

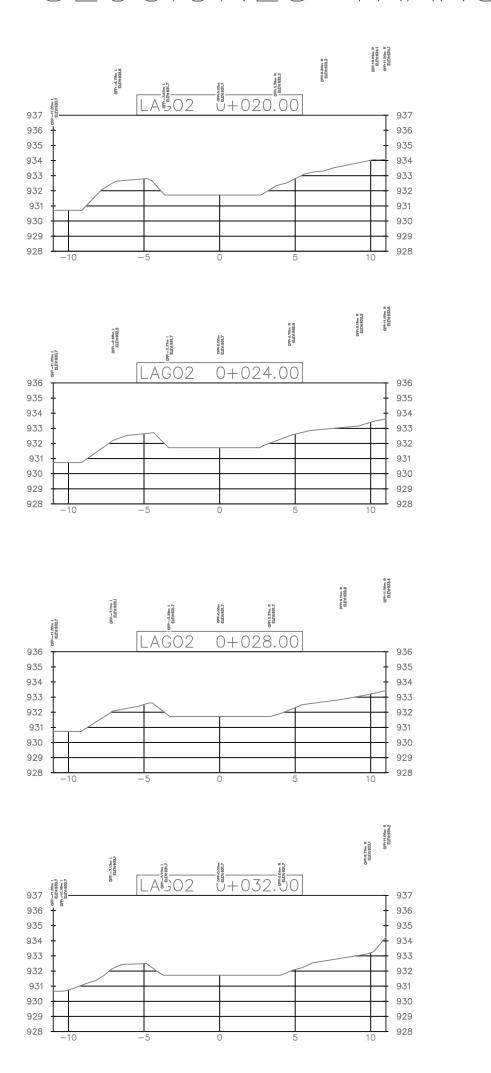
SECCIONES TRANSVERSALES DE CADA LAGO

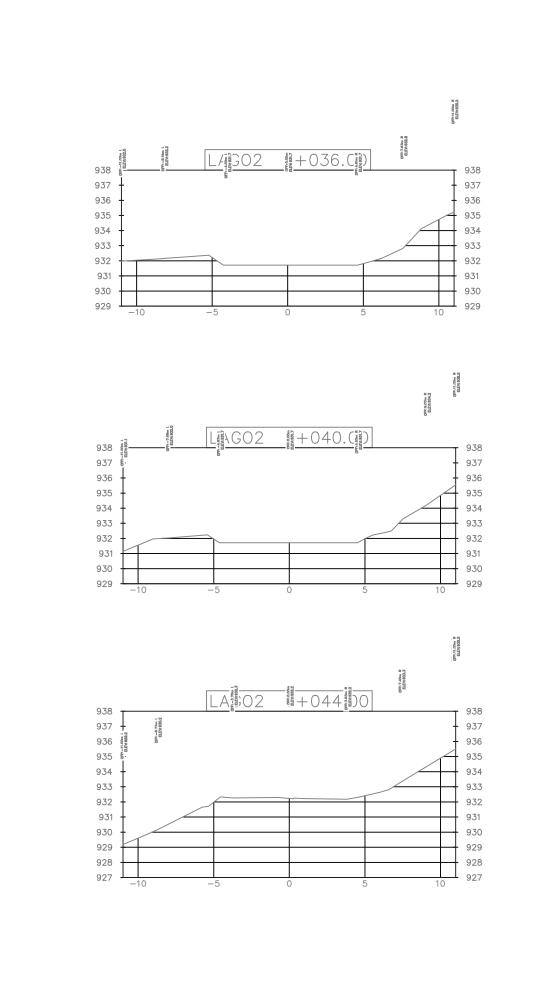


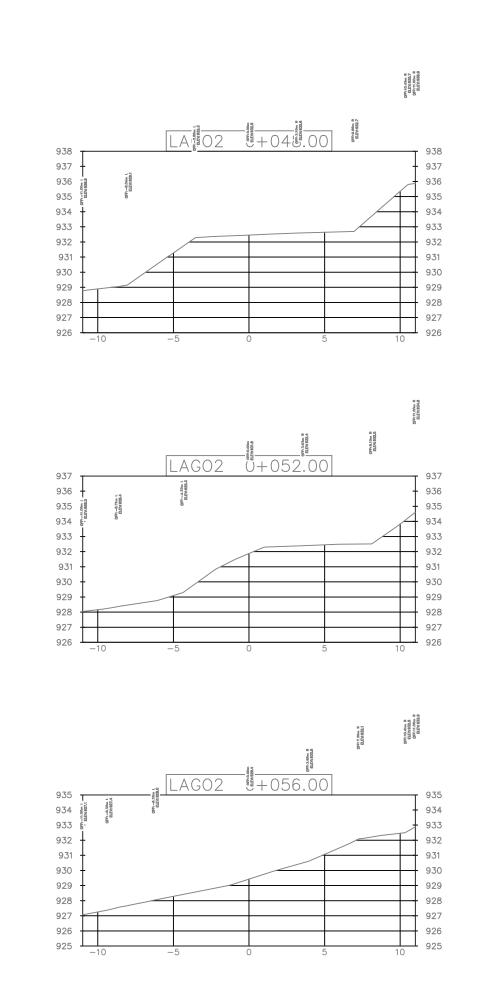
PERFILES LONGITUDINALES DE CADA LAGO



SECCIONES TRANSVERSALES DE CADA LAGO



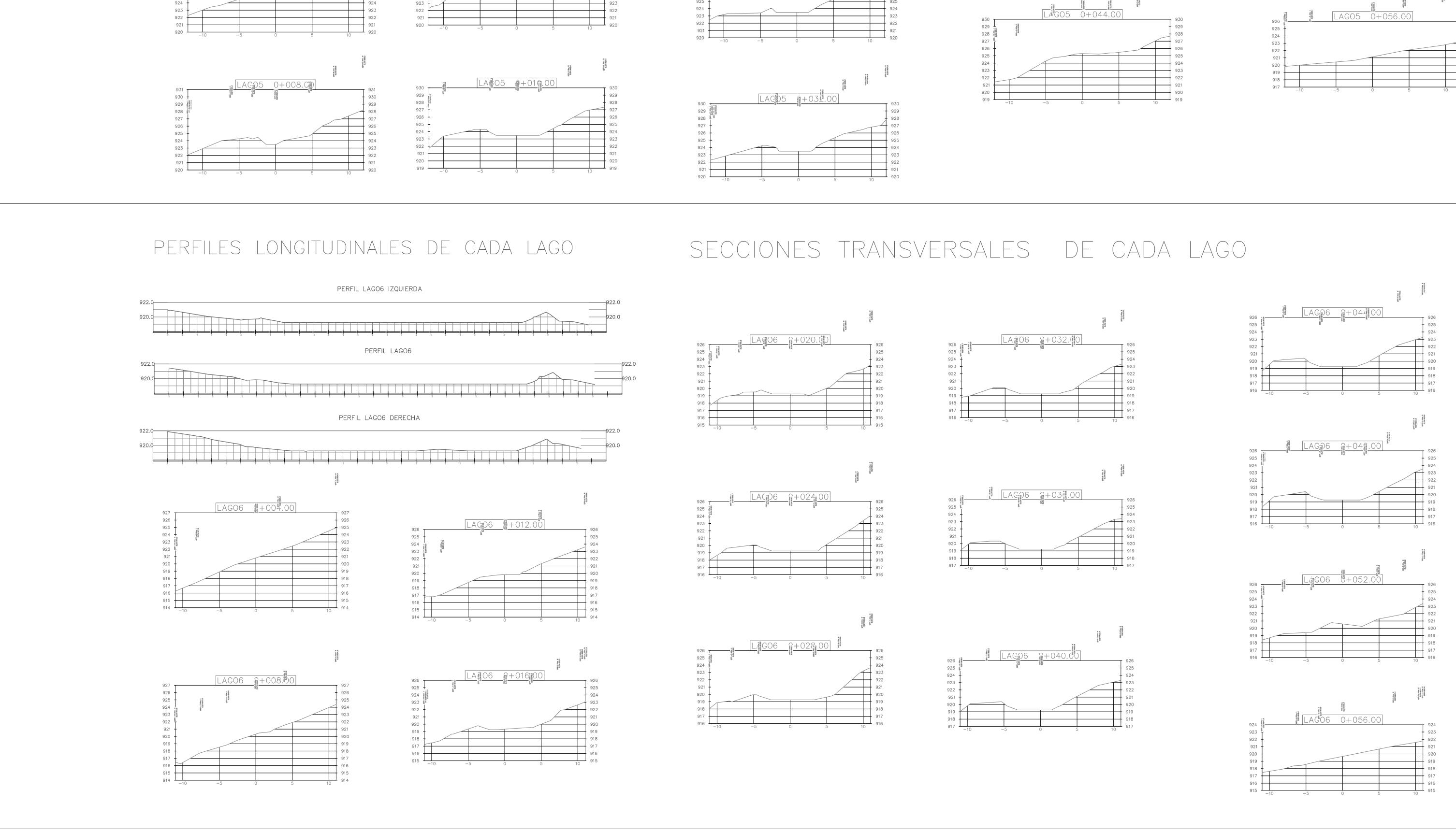




SECCIONES TRANSVERSALES DE CADA LAGO PERFILES LONGITUDINALES DE CADA LAGO PERFIL LAGO3 IZQUIERDA LAGO3 0+036.00 PERFIL LAGO3 LAGO3 0+024.00 LAGO3 (18) + 052. (18) C PERFIL LAGO3 DERECHA LAGO3 0+040.00 LAGO3 0+028.00 LAGO3 0+004.00 LAC:03 ## +056.00 LAGO3 0+044.00 LAG03 0+032.00

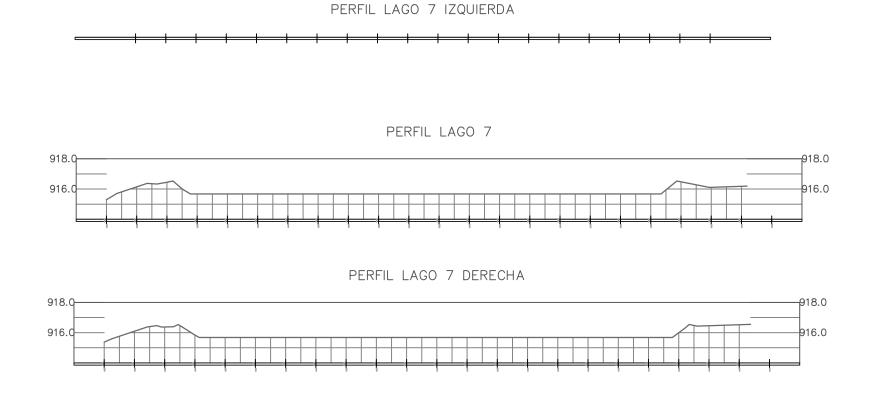


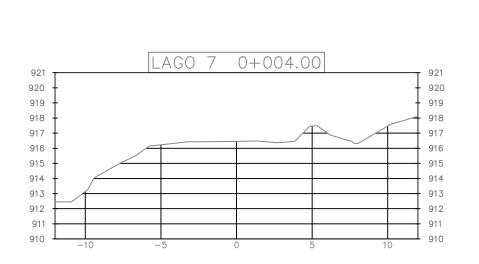
SECCIONES TRANSVERSALES DE CADA LAGO PERFILES LONGITUDINALES DE CADA LAGO PERFIL LAGO5 IZQUIERDA LAC-19895 1989 00 LA: 105 (100 + 036.0) PERFIL LAGO5 PERFIL LAGO5 DERECHA LAC's + 024.00 LAC: 1905 - 4052.00 100 mines 4 Company 100 mi LA 1989 05 499 + 012. C 1989 LA6505 +028.00 LAG05 0+056.00 LA 1 (982.00) (AC - 100 -

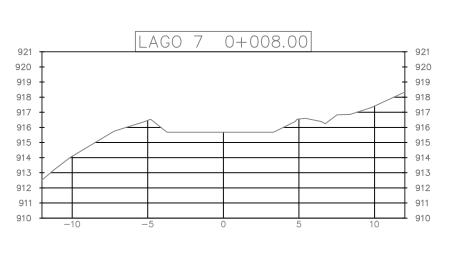


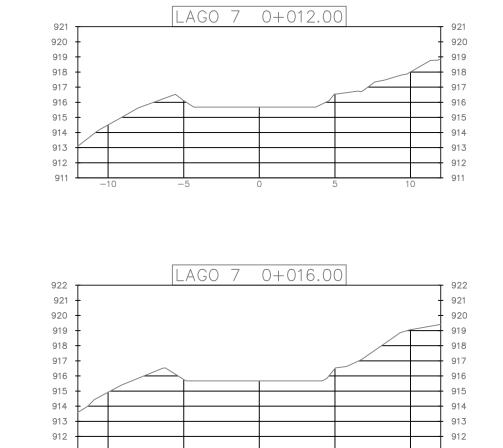
PERFILES LONGITUDINALES DE CADA LAGO

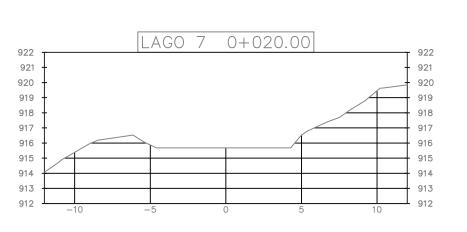
SECCIONES TRANSVERSALES DE CADA LAGO

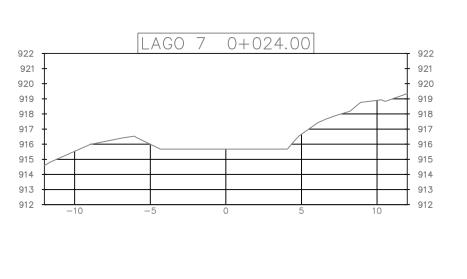


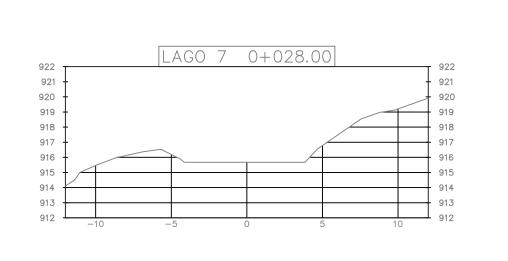


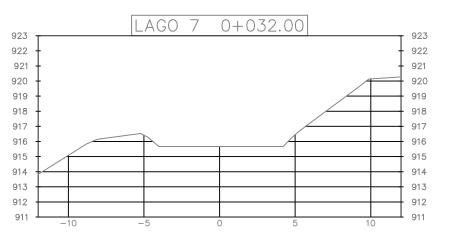


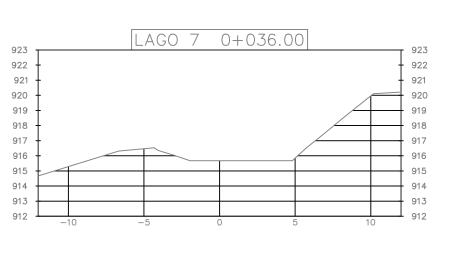


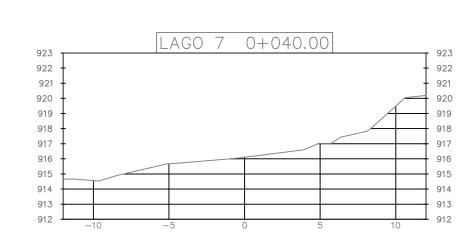














PERFILES LONGITUDINALES DE CADA LAGO

PERFIL LAGO 8 IZQUIERDA 916.0 917.0 918.0

SECCIONES TRANSVERSALES DE CADA LAGO





PERFILES LONGITUDINALES DE CADA LAGO

SECCIONES TRANSVERSALES DE CADA LAGO

